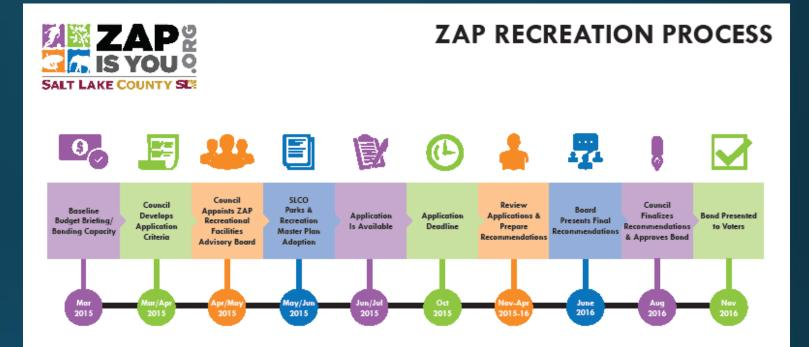
ZAP Parks & Recreation Bond Projects

ZAP Parks & Recreation Bond History

- In 1996, 2006 & 2016 the SLCo Council placed on the election ballot a request for voters to approve a 10-year General Obligation (G.O.) bond
- The bond proceeds were used to fund ZAP related recreational facilities throughout the County.
- 17 Member Review Board
- Separate from the ZAP statute which funds operations

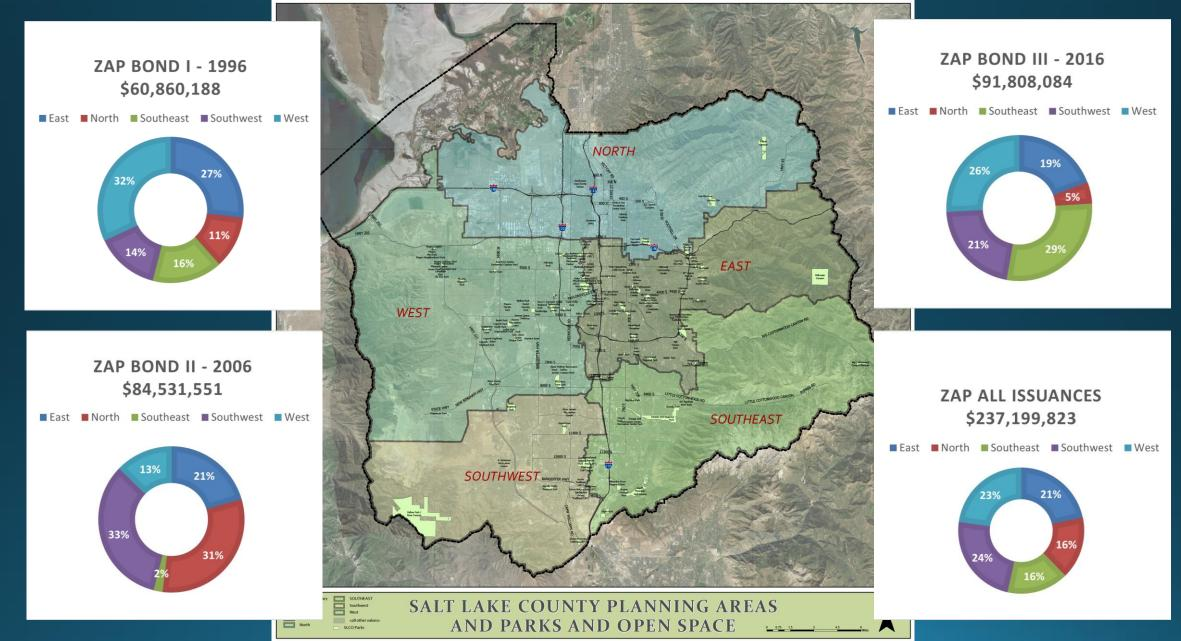


THE ZAP RECREATIONAL FACILITIES ADVISORY BOARD WILL CONSIST OF:

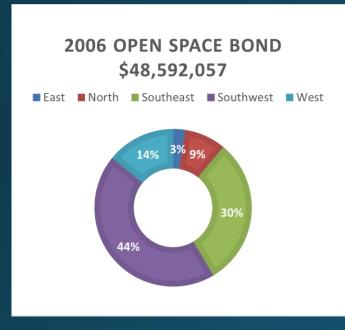
- 5 Community At-Large Members
- 4 Mayors
- 1 Member of the Salt Lake County Open Space Advisory Board
- 2 Members of the Salt Lake County Parks & Recreation Advisory Board
- Salt Lake County Parks & Recreation Division Director
- · Additional Members (4) at the discretion of the Salt Lake County Council
- 2 Non-Voting Members (Salt Lake County's Community Services Department Director and ZAP Program Director)



ZAP - Parks & Recreation Bond Funding History



Other Parks & Recreation Bond Funding History



<figure>

2016 Parks & Recreation Bond Projects Project Updates

\$59 Million / New Projects \$31 Million / Capital Renewal & Replacement

2016 Parks & Recreation Bond - Project list

\$59 Million - Major Projects	(Completed projects in yellow)		
<u>Project</u>	<u>Planning Area</u>	Preliminary Cost	
Knudsen Nature Park	East	2,700,000	
Pioneer Crossing Park	West	3,000,000	
Magna Regional Park, Phase One	West	11,200,000	
Cottonwood Heights Rec Pool	East	2,400,000	
Wheeler Outdoor Education Center	East	2,750,000	
Bingham Creek Regional Park-Ph 1	Southwest	12,000,000	
Jordan River Water Trail	All	2,100,000	
White City - Sandy Trail	Southeast	1,600,000	
Draper City Recreation Center	Southeast	19,500,000	
SLC - Multi-use Sports Courts	North	25,000	
SLC - Oak Hills Tennis Center	North	1,750,000	

\$31 Million - Maintenance Projects (Completed projects in yellow)

<u>Project</u>	Planning Area	Preliminary Cost
Acord Ice Center	West	447,113
Big Bear Park	Southeast	347,867
Big Cottonwood Regional Park	East	267,000
Butler Park	East	6,809
Canyon Rim Park	East	29,843
Central City Recreation Center	North	568
Copperton Park	Southwest	395,697
Copperview Recreation Center	East	126,807
Cougar Park	West	31,283
County Ice Center	East	263,511
Creekside Regional Park	East	564,463
Crestwood Park	East	283,971
Dimple Dell Recreation Center	Southeast	246,288
Granite Park	Southeast	27,327
Dimple Dell Regional Park	Southeast	3,878,451
Equestrian Park	Southwest	5,000,000
Fairmont Aquatics Center	North	35,000
Gene Fullmer Recreation Center	West	109,292
Harmony Park	East	480,000

\$31 Million - Maintenance Projects – continued

(Completed projects in yellow)

<u>Project</u>	Planning Area	Preliminary Cost
Holladay Lions Recreation Center	East	90,458
Hunter Park	West	39,691
JRT Holm Trailhead	West	30,279
JRT Madison Trailhead	West	23,240
Kearns Recreation Center	West	42,230
Liberty Pool	North	169,663
Magna Copper Park	West	323,128
Magna Recreation Center	West	26,385
Magna Outdoor Pool	West	147,005
Mill Hollow Park	East	128,065
Mountain Trails	East / SE / SW	1,000,000
Olympus Hills Park	East	84,033
Oquirrh Regional Park	West	5,146,265
Irrigation Central Control System	All	449,542
Parks & Recreation Signage	All	251,330
Redwood Recreation Center & Park	West	343,929
Riverview Park	East	280,000
SLC Sports Complex	North	956,357
South County Outdoor Pool	Southwest	105,630
Southridge Park	West	1,680,000
Sugar House Regional Park	North	947,615
Taylorsville Outdoor Pool	West	156,377
Taylorsville Recreation Center	West	50,647
Union Park	East	346,765
South Jordan - East Riverfront Park	Southwest	583,347
UA Playground - Holladay Lions	East	791,653
UA Playground - Bingham Creek	Southwest	200,000
UA Playground - Magna Reg Park	West	300,000
Valley Regional Park	West	62,723
Vista Park	West	114,543
Bingham Creek Reg Park (BMX)	Southwest	80,136
Wheeler Historic Farm	East	275,758

Dee Glen Tennis Center – SLC Under Construction

North Planning Area



Building foundations are complete



9/16/2019

Dee G

Dee Glen Tennis Center





Dee Glen Tennis Center

Sugar House Park - Playground Replacement Completed

North Planning Area






Knudsen Nature Park - \$2,700,000 Completed

East Planning Area



Cottonwood Heights Recreation Center Pool Renovation - \$2,400,000 Completed



East Planning Area

Wheeler Farm Outdoor Education Center Project Budget \$3,379,264 (Bond funding, donations)

- Construction currently on hold
- Negotiating with Surety Company to resume construction this spring
- Construction Complete 4-6 months after construction resumes





Oquirrh Park Improvements, Kearns Completed

- Various park improvements including new playground, walking paths, restroom, pavilions, and maintenance building
- Completed Fall 2020



West Planning Area



Magna Regional Park – Phase I 7200 West 4000 South – Magna Under Construction

- Most Concrete complete
- All buildings and structures are up
- Splash pad in progress





West Planning Area

Pioneer Crossing Park West of WVCC – West Valley City Construction set to begin summer 2021



OPTION 1 APTIST'S SKETCH

SLCO PIONEER CROSSING

1 ATC Sitio Design, Inc Landsage Artification & Artification Sta Content

L-L102

West Planning Area

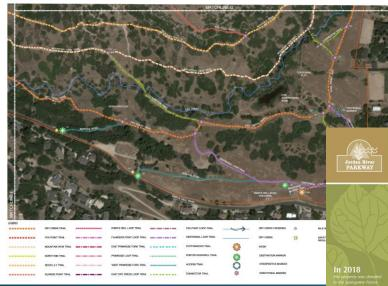
Draper Recreation Center - \$19,5000,000 Completed

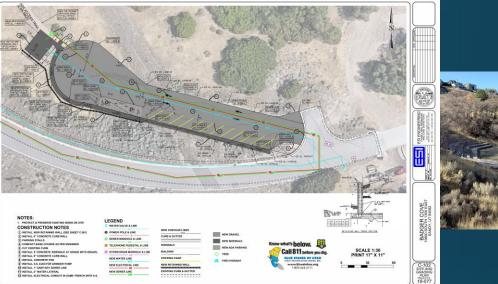
Southeast Planning Area



Dimple Dell Regional Park Construction in progress

- Multiple projects: •
- Amphitheater removal ٠
- Vegetation Management Plan •
- Interpretive signage ٠
- Wayfinding signage ٠
- Trailhead improvements •
- **Restroom improvements** ۲





Southeast Planning Area





Welcome to the Springview Farms **Migratory Wildlife Bird Refuge**

his land, approximately sev acres, has been dedicated as refuge for the preservation of the any birds and wildlife that freque

California (



Big Bear Park - Playground Replacement Completed

Southeast Planning Area



Equestrian Park – Site Improvements & Barn Replacement Project Completed









East Riverfront Inclusive Playground, South Jordan Completed



Southwest Planning Area



Before



After

Bingham Creek Regional Park – Phase I 5200 West 9800 South, South Jordan Construction in progress

 Phase 1 – 70 Acres Developed Park plus 2.5 Miles of Bike Trails

Southwest Planning Area





Jordan River Water Trail

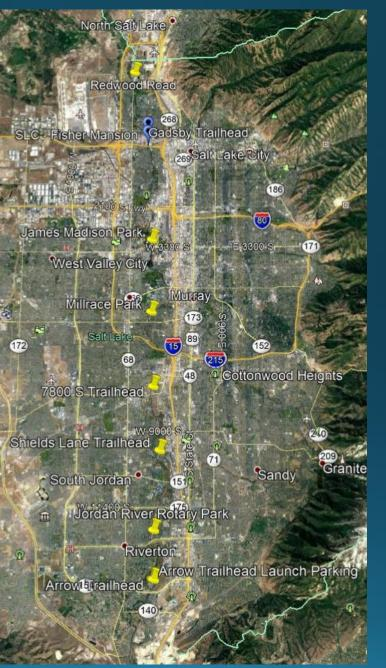
• Water Trail Phase I Implementation

• 7 launch locations

- Redwood Road Trailhead (1835N) Complete
- James Madison Park (3300S)
- Millrace Park (5400S)
- 7800 S Trailhead (7800 S)
- Shields Lane Trailhead (9900S)
- Jordan River Rotary Park (12300S)
- Arrow Trailhead (13900S)
- Arrow Trailhead Parking

Construction Start: Summer 2021

- Hazard Portages
 - North Jordan Canal Under Construction
 - Brighton/Northpoint In Design



All Planning Area

Jordan River Water Trail

All Planning Area

- Sandy North Jordan Canal Diversion Portage
 - Downstream Ramp Begun
 - Scheduled Completion April 2021





- Redwood Road Trailhead
 - Partnership with SLC
 - Construction Completed Fall 2020